Estimation of TOA Radiative Fluxes from the Geostationary Earth Radiation Budget (GERB) Instrument Data


Nicolas Clerbaux and GERB team Royal Meteorological Institute of Belgium

SPIE – AM03 – San Diego - August 8th 2003

Content

- The GERB project
- The GERB instrument
- Ground segment organisation
- Overview of data processing and synergy with SEVIRI imager
- Accessing the data
- Conclusions

The GERB Project



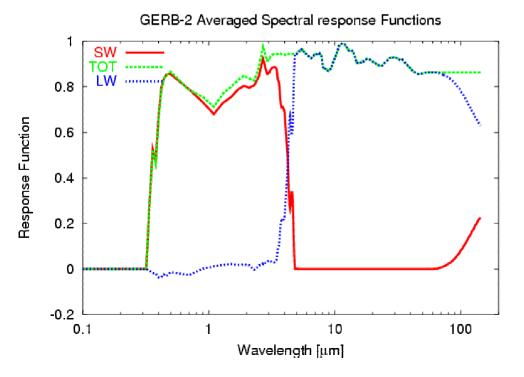
- Additional payload for EUMETSAT's Meteosat Second Generation geostationary satellites.
- Broadband radiometer on the geostationary orbit
 -> high temporal sampling.
- Synergy with CERES-EOS program.

Scientific goals

- Diurnal cycle and synoptic variability (tropical convection, marine strato-cumulus),
- Clouds and water vapour in the ERB,
- Constraints for NWP model,
- Improvement of LEO diurnal model and broadband BRDF,
- Synergy with SEVIRI visible calibration.

The GERB Instrument

- 2 channels BB radiometer: shortwave and total
- Black-bodies, solar integrating sphere
- Array of 256 thermopiles detectors
- Footprint size of ~ 50 km





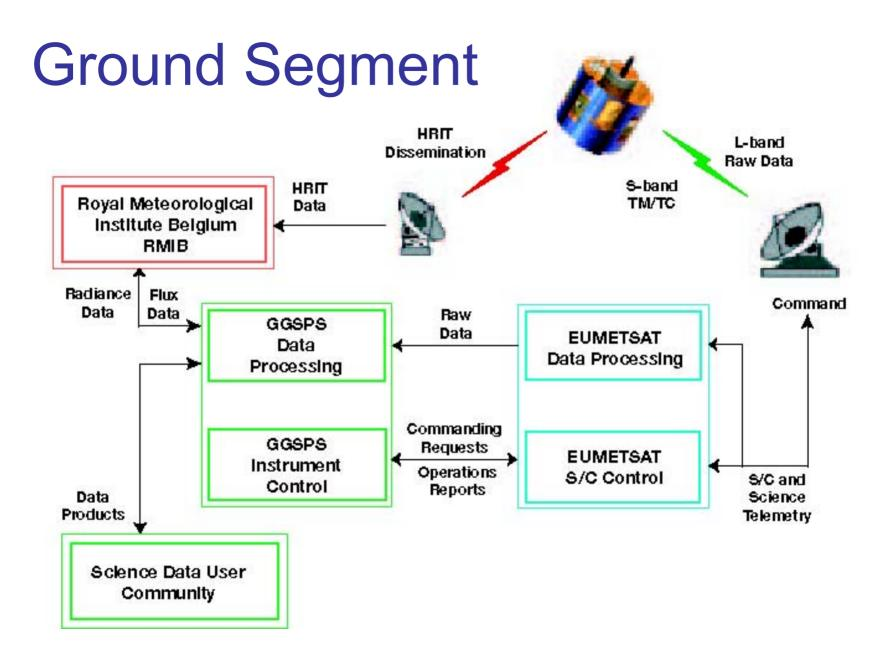


Image Acquisition

1 column (SW or TOT) for each satellite rotation (0.6s) Need a de-spinning mirror, Image = 282 columns (2'50") Cycle of 3 TOT and 3 SW images in 15'



shortwave



Distributed Ground Segment

- Rutherford Appleton Laboratory, RAL:
 - data calibration
 - data geolocation
- Royal Meteorological Inst. of Belgium, RMIB:
 - longwave estimation,
 - data unfiltering
 - radiance-to-flux convertion
 - enhancement of the spatial resolution
 - near-real time dissemination

The SEVIRI

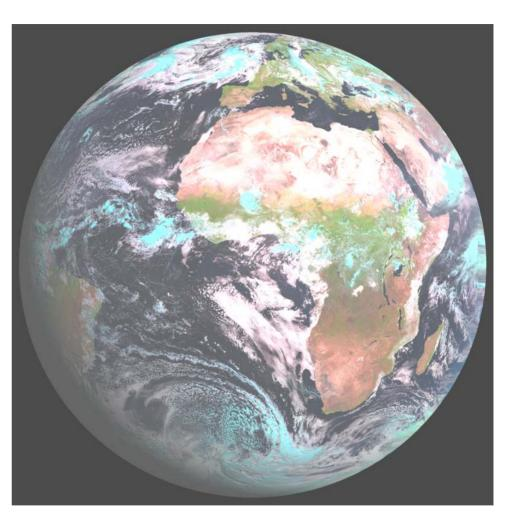
Spinning Enhanced Visible and InfraRed Imager

The new generation of EUMETSAT imager

3 kilometers and 15'

12 Channels :

- 0.6, 0.8, 1.6, 3.9, 6.2, 7.3, 8.7, 9.7,10.8,12, 13.4µm
- High resolution Visible (HRV) at 1 km.

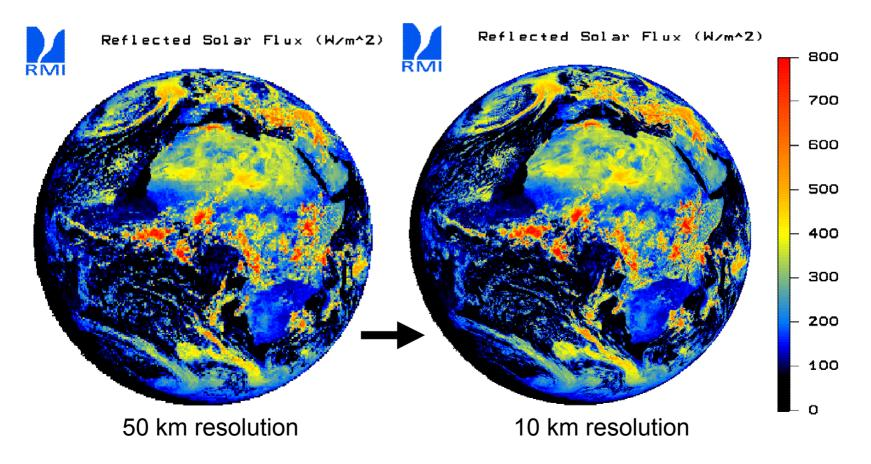


Synergetic use of SEVIRI

- provides spectral information useful for the GERB data unfiltering,
- allows an accurate scene identification needed to select the ADM in the CERES-TRMM ADMs set:
 - Surface type,
 - Cloud fraction in the GERB footprint (0...100%),
 - cloud optical depth τ ,
 - cloud thermodynamic phase (water/ice),

expand the spatial resolution 50 ->10 km

Method: Estimate BB radiances at high spatial resolution (NB-to-BB conversion) and "renormalize" those estimates using GERB measurement



Level 2 GERB Data (fluxes)

- Separate files for reflected solar flux and for emitted thermal flux.
- Also in the files: radiances, surface and cloud cover characteristics, viewing angles.
- Rectified products on geostationary equalangle grids (50km and 10km).
- 15 minutes rate.

Accessing the Level 2 data

 Near-real time data and/or 10km data from the RMIB FTP site:

http://gerb.oma.be ftp://gerb.oma.be

- Archive of 50 km data from the RAL site <u>http://ggspspro.ag.rl.ac.uk</u>
- Free of charge but user must register.

Conclusions

- First broadband radiometer on the geostationary orbit,
- Data acquisition started Dec. 2002
- On-going commissioning and validation,
- Instrument works fine,
- Estimation of the fluxes from the instrument radiance based on SEVIRI data and CERES ADM's